

MDP Line 16
Replacement
Pipeline
Construction
Update

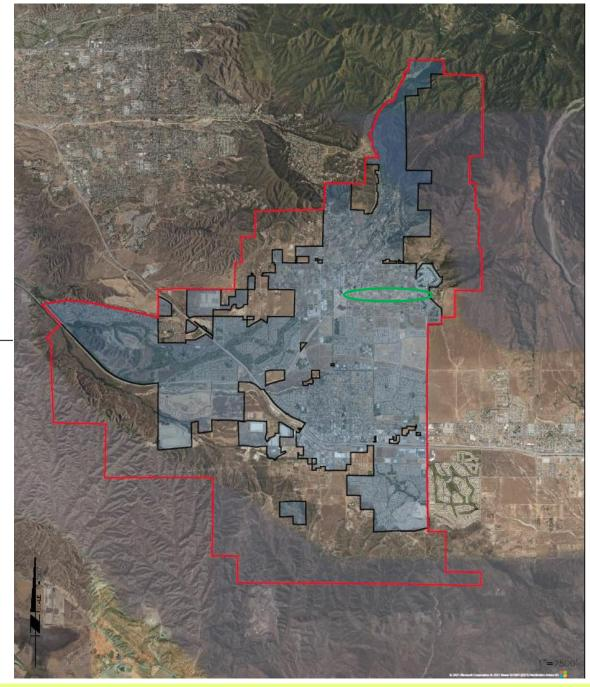
July 28, 2022





MDP Line 16 Replacement Pipeline Project PROJECT OBJECTIVE/SUMMARY

- PIPELINE REPLACEMENT PROJECT TO RE-ALIGN EXISTING DISTRICT FACILITIES TO AVOID INTERFERENCE WITH THE MDP LINE 16 STORM DRAIN PROJECT
- REPLACEMENT PIPELINES LOCATED WITHIN GRAND AVENUE FROM BCVWD NCRF PH II (WEST) TO BELLFLOWER ST. (EAST)
- BCVWD HAS WORKED COOPERATIVELY WITH RCFC&WCD TO COMPLETE CONSTRUCTION
- REPLACING 9 SEGMENTS OF EXISTING PIPELINE WITHIN GRAND AVENUE THAT WERE IN CONFLICT WITH THE ALIGNMENT OF THE STORM DRAIN
 - 2,820 LF NEW 8" DIP
 - 3,315 LF NEW 12" DIP
- REPLACED PIPELINE SEGMENTS WHICH WERE IDENTIFIED IN THE DISTRICT'S CAPITAL IMPROVEMENT PLAN/MASTER PLAN



BEAUMONT CHERRY VALLEY
WATER DISTRICT

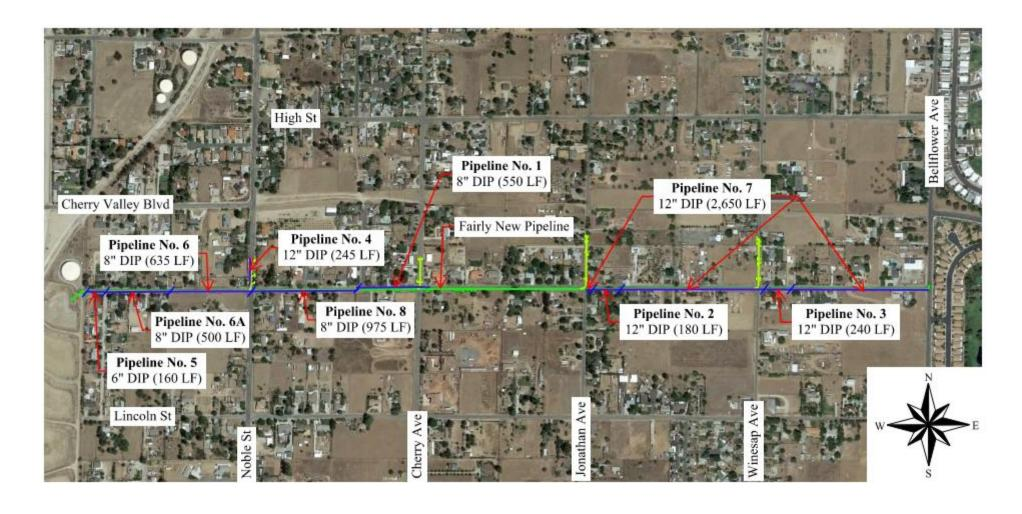
SERVICE BOUNDARY AND SPHERE OF INFLUENCE

MDP LINE 16 REPLACEMENT PIPELINE PROJECT VICINITY

SPHERE OF INFLUENCE SERVICE BOUNDARY LOCATION OF PROJECT




MDP Line 16 Replacement Pipeline PROJECT LOCATION



EL MONTE DRIVE

















MDP Line 16 Replacement Pipeline – Original Pipeline





MDP Line 16 Replacement Pipeline – Pavement Progress

LOOKING WEST BETWEEN BELLFLOWER AND WINESAP



Questions

